City of FRESHIE

Redistricting Draft Maps

December 2, 2021



Dr. Jeff Tilton, Senior Consultant

National Demographics Corporation

Redistricting Process

Step	Description
Initial Hearings July/August 2021	 Held prior to release of draft maps Education and to solicit input on the communities in the Districts Thursday, July 15, 6:15 p.m. Thursday, July 29, 11 a.m. Thursday, August 19, 6 p.m.
Census Data Releases	 Census Bureau releases official 2020 Census population data – Aug. 12 California's official 'prisoner-adjusted' 2020 redistricting data – Sept. 21, 27
Town Hall Meetings October 16, 2021	 Solicit input on the communities in the Districts 10 a.m. (Hoover High School) 2 p.m. (Fresno City College) 6 p.m. (Fresno City Hall)
Draft Map Hearing November 4, 2021	• Discuss the draft maps
Draft Map Hearing December 2, 2021	 Discuss and select final map Discuss and determine election sequence, if necessary

Redistricting Rules and Goals

1. Federal Laws

Equal Population

Federal Voting Rights Act

No Racial Gerrymandering

2. California Criteria for Cities

- 1. Geographically contiguous
- 2. Undivided neighborhoods and "communities of interest"

(Socio-economic geographic areas that should be kept together)

- 3. Easily identifiable boundaries
- 4. Compact

(Do not bypass one group of people to get to a more distant group of people)

Prohibited: "Shall not favor or discriminate against a political party."

3. Other Traditional Redistricting Principles

Minimize voters shifted to different election years

Respect voters' choices / continuity in office

Future population growth

Preserving the core of existing districts



2020 Census

Fresno Current Districts Official Demographics									
District		1	2	3	4	5	6	7	Total
	Total Pop	78,683	80,923	73,478	81,061	81,167	76,899	72,363	544,574
	Deviation from ideal	887	3,127	-4,318	3,265	3,371	-897	-5,433	8,804
	% Deviation	1.14%	4.02%	-5.55%	4.20%	4.33%	-1.15%	-6.98%	11.32%
	% Hisp	55.7%	38%	61%	47%	59%	26%	69%	51%
Total Pop	% NH White	22%	37%	12%	24%	10%	50%	11%	24%
	% NH Black	9%	7%	13%	8%	6%	4%	6%	8%
	% Asian-American	10%	15%	10%	18%	22%	16%	12%	15%
	Total	47,149	55,628	38,990	50,767	41,610	53,898	35,318	323,359
Citizen Voting Age Pop	% Hisp	44%	32%	51%	42%	51%	21%	57%	41%
	% NH White	34%	48%	20%	34%	17%	62%	22%	36%
	% NH Black	11%	7%	19%	8%	7%	3%	8%	9%
	% Asian/Pac.Isl.	9%	11%	10%	14%	23%	13%	12%	13%

Ideal population per District: 77,796

Neighborhoods/Communities of Interest

Neighborhoods

- 1. What is your neighborhood?
- 2. What are its geographic boundaries?

In the absence of public testimony, planning records and other similar documents may provide definition.

Communities of Interest

- 1. What defines your community?
- 2. Would this community benefit from being "included within a single district for purposes of its effective and fair representation"?

Communities of Interest may <u>not</u> include relationships with political parties, incumbents, or political candidates.

Neighborhoods/Communities of Interest

- West Area Neighborhood Plan
- Districts should run North to South (due to economic diversity)
- Shaw Avenue splits a community of interest
- Keep working class neighborhoods (former county islands) in a single district
- Working class needs to be separated from affluent
- Southwest Fresno
- Sunnyside
- Follow school district lines

- Keep Tower District together with downtown
- Westside should not be divided
- Keep school districts undivided
- Punjabi now divided in three different districts; split on east and west of 99
- Hmong Communities
- Hmong-specific border West Chestnut, north Belmont, south Johnson, hub of big Asian business center, Asian Center
- High school attendance areas
- Punjabi, Hmong communities

Submissions were edited for clarity and brevity

Draft Maps: November 4, 2021


Total drafts maps: 10

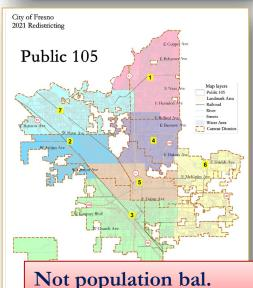
Public submitted: 7

NDC produced: 3


Noncompliant: 4


Noncompliant: 103, 104, 105, 106





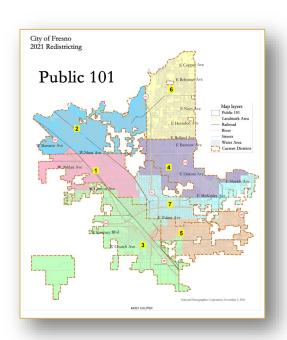
November 4, 2021, Public Hearing

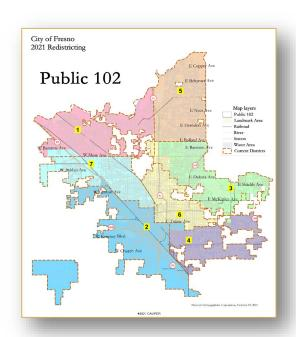





Public: 101, 102, 107

November 4, 2021, Public Hearing

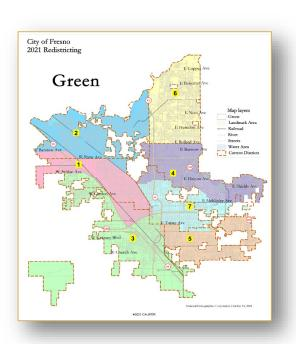


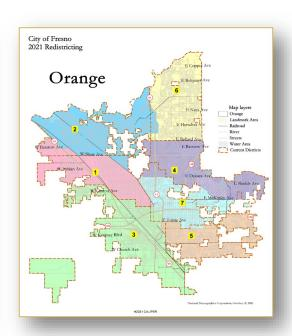


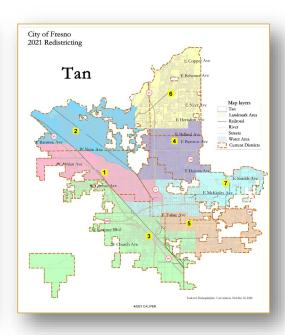


NDC: Green, Orange, Tan

November 4, 2021, Public Hearing







Draft Maps: December 2, 2021

Total drafts maps: 4*

Public submitted: 4


NDC produced: 0

Noncompliant: 1

^{*} Deadline for consideration for December 2 Public Hearing: November 19, 5 p.m.


Noncompliant: 110


December 2, 2021, Public Hearing




Public: 108, 109, 111

December 2, 2021, Public Hearing

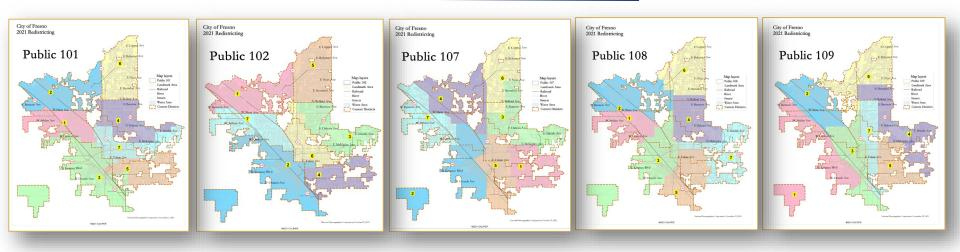







The Finalists:

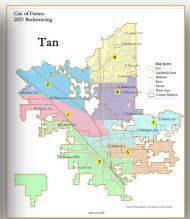
101, 102, 107, 108, 109, 111, Green, Orange, Tan







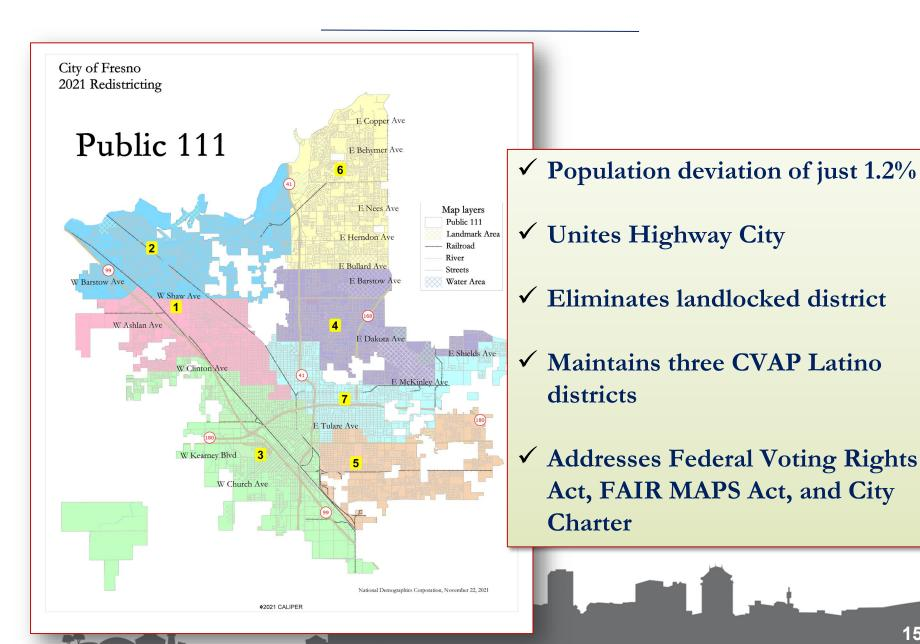




Compliance with Charter Provision

Number of Council-members Per District by Plan								
Plan		Complies with						
	1	2	3	4	5	6	7	Charter?
NDC Green	1	1	1	1	1	1	1	Yes
NDC Orange	1	1	1	1	1	1	1	Yes
NDC Tan	1	1	1	1	1	1	1	Yes
Public 101	0	1	2	1	1	1	1	No
Public 102	1	2	1	0	1	1	1	No
Public 103	0	1	1	1	1	1	2	No
Public 104	0	1	1	1	1	1	2	No
Public 105	1	0	2	1	2	0	1	No
Public 106	1	2	0	1	1	2	0	No
Public 107	0	1	0	1	3	2	0	No
Public 108	0	1	2	1	1	1	1	No
Public 109	0	0	2	0	0	2	3	No
Public 110	0	1	2	1	0	1	2	No
Public 111	1	1	1	1	1	1	1	Yes

Recommended: 111



Public Hearing / Discussion