


### LAND USE PLANNING

## What is land use planning?

Process for guiding the physical development of the city




# Planning Tools

screwdriver

General Plans
Specific Plans



## General Plan (2014)



- "Constitution" for all future development
- Includes maps, policies and implementation measures
- Must be comprehensive, consistent and long range

#### Contents of a General Plan

# Required Elements

- Land Use
- Circulation (Transportation)
- Open Space
- Conservation
- Safety
- □ Noise
- Housing

### Contents (continued)

# Optional Elements

- Economic Development and Fiscal Sustainability
- Historic and Cultural Resources
- Healthy Communities
- Implementation

### Key Concepts of Fresno's General Plan

- Economic Development and Downtown & Neighborhood Revitalization
- Emphasis on infill
- Updated Urban Form: Mixed Use /Transit
- Fiscal Efficiency
- Farmland Preservation
- Complete Neighborhoods
- Complete Streets, Safer Routes to School, and Multimodal connectivity
- Measurable Results

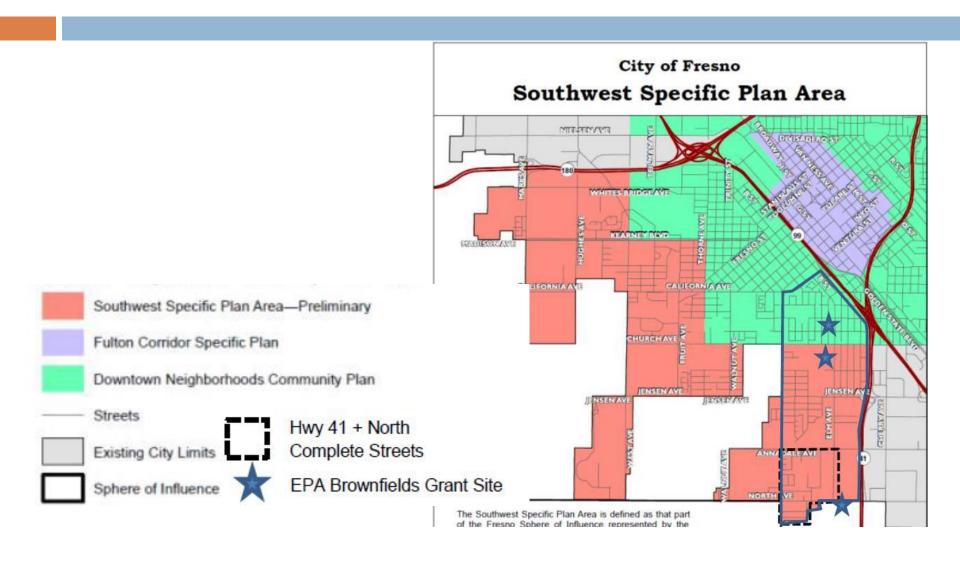
### Specific Plan

- Purpose: to refine and <u>implement</u> the General Plan
- Must be consistent with the General Plan & Airport Land Use Plans
- Flexible Focus
- May include:
  - Land use, design and zoning regulations
  - Infrastructure plans
  - Financing program

## What plans do

They lay out the rules for development, can incentivize investment, and be an advocacy tool for the community, but plans alone do not guarantee new development.

### Other Planning Efforts



### **Contact Information**

Sophia Pagoulatos, Planning Manager

City of Fresno

Development and Resource Management Dept.

Sophia.Pagoulatos@fresno.gov

(559) 621-8062